

Calblanque, Monte de las Cenizas y Peña del Áquila Regional Park

It encompasses some 2800 HA and is found situated at the eastern end of the coast of the Region of Murcia, between Portmán and Cabo de Palos.

In this protected area, you will find beaches, woodlands, shrublands, dry riverbeds and cliffs. The great variety of these environments allows them to be inhabited by numerous species of flora and fauna; some threatened or highly exclusive, such as the Cartagena Cypress, the Cartagena Rock Rose, the Spanish Toothcarp or the Bonelli's Eagle.

Its geological diversity and cultural heritage also stand out, given that it exhibits such features as Las Cenizas Military Battery and the Roman Road, and features that display salt making, agricultural and mining traditions.

Public Use Services

	P	Ŧ	х х		*	0		P
	Car Park	Tables and benches	Toilets	Viewpoint	Trail	Information	Recharge Point	Bicycle Parking
Las Cobaticas	~	~	~	×	~	~	~	 Image: A start of the start of
El Atochar	>	×	×	~	~	×	×	~

There are no water and food outlets within the Regional Park. For these services we recommend you visit the nearest municipalities as Los Belones, Cabo de Palos or Portmán

During your visit...

not permitted.

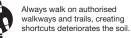
collect their excrement.

The municipal regulation does

beaches throughout the year.

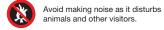


Leave your vehicle in the dedicated car parks.



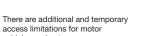
Respect the flora and fauna, gathering and collecting is







Call 112 if you see a sea turtle or its tracks or any other injured or dead anima.



vehicles and pets. For more information you can contact Las Cobaticas Visitor Centre







Take responsibility for the waste

you generate, usecontainers

located in the park entrance.

Remember that butts and

food are also garbage.

APPROVED TRAILS IN The regional Park	Start	End	Distance	Estimated Duration	Circular	Observations
Mediterranean Trail GR-92	Cala Reona	Portmán	20 km	4 h 30 min	No	Stretch through the Regional Park
SECTIONS OF THE GR-92 On the way through Calblanque	Cala Reona	Mirador de Punta Negra	2,3 km	50 min	No	Sections not authorised for bicycles. Presence of mining wells and cliffs.
	Punta Negra Viewpoint	Playa Larga	3,4 km	50 min	No	Floodable sections
	Playa Larga	Cala del Barco	5 km	1 h 15 min	No	Sections along cliffs
	Cala del Barco	Monte de las Cenizas	4 km	50 min	No	
	Monte de las Cenizas	Roman Road (western end)	3,5 km	1 h 15 min	No	
Cabezo de la Fuente Circular Trail PR-MU 1	Las Cobaticas Visitor Centre	Las Cobaticas Visitor Center	7,8 km	2 h 30 min	Sí	Includes shared sections with vehicles and no bike-friendly sections.
Monte de las Cenizas Trail PR-MU 2	Portmán-Los Belones road crosses with Llano de Beal road	Monte de las Cenizas Viewpoint	3 km	50 min	No	Presence of non-upgraded military constructions and cliffs.
Llano del Beal Trail PR-MU 3	Llano del Beal	Roman Road (western end)	6,4 km	1 h 30 min	No	Bicycles not permitted on the Roman Road section.



Trails of the Park

FOSSIL DUNE TRAIL

Estimated time: 25 min

Start and end: El Atochar car park

Type: Circular

Distance: 2 km

Difficulty: Low

This short trail, will bring you close to an ancient seabed

declared a "Geomorphological Reservation Zone"



MINING TRAIL

Within the forest of Pines and Cypress

of Cartagena, you will find the

signs of mining activity.

Views from Llano del Beal Trail

Las Cenizas Military Battery

Existence of mine shafts Please do not leave the established route

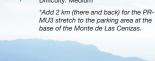
Printed

23

Collado de los Mosquitos Alternative

Type: Circular Type: Linear Estimated distance and time: 2 km 35 mins* Start: Detour on PR-MU3 (on the RM-F42) End: Peña del Águila Viewpoint









ezo de la Euente from the Tr